

Response RBWM Borough Local Plan Borough Local Plan 2013 to 2033

This submission to the RBWM Regulation 19 Consultation is made by Bray Parish Council. This submission is in addition to the submission that we have made with a number of other organisations. This submission deals with additional matters that are of particular concern to this organisation.

Bray Parish Council

www.brayparishcouncil.gov.uk

Contact: clerk@brayparishcouncil.gov.uk
Organisation Type – Secular Parish Council
Members – 13 +21 vacancies (as at the time of writing)
- 10 Independents (including 4 co-opted members)

- 3 RBWM Conservative Councillors

Population – 7653 of which 19% are children

Dwellings – 3650.

Bray Parish submitted a response for the Regulation 18 consultation and have been extremely concerned that the following issues that were raised as part of our submission have not even been discussed with the Council nor addressed in the Regulation 19 consultation documentation.

Bray Parish Council (BPC) knows from the work carried out over the past six and a half years by the Bray Parish Neighbourhood Plan Working Group (the Bray Plan has been adopted by BPC and lodged with RBWM) that residents of the Bray Parish cherish and wish to retain and improve their Green Belt and, in particular, the Green Gap between Windsor and Maidenhead. This "Green Gap" adds to, and has the potential to further enhance the "Setting of the River Thames"

Bray Parish lies between Windsor and Maidenhead and is bordered to the north by the River Thames. The villages and hamlets were originally scattered amongst the dense woodland of Windsor Forest, which still accounts for a sizeable portion of the southeast corner of the parish.

The parish is 2684 hectares (6632 acres) in area, 94.6% of which is Green Belt.

Attached to this document is a copy of the Bray Parish Neighbourhood Plan 2013 – 2033 (Appendix A) for further information and BPC would specifically refer readers to the Vision Statement on page 6. "The plan wishes to protect the distinct character of the parish villages and hamlets and maintain the separation between them by safeguarding the Green Belt" thus preventing urban sprawl." According to the National Planning Policy Framework section 9 page 19 the Government attaches great importance to Green Belts, as too, do the residents of Bray Parish. The Bray Neighbourhood Plan reflects this local opinion. The Bray Parish Neighbourhood Plan was lodged with RBWM in November 2016 and the regulation 16 consultation was only completed in September 2017 and the plan sent for Inspection.

The Borough Local Plan lists a number of potential locations for housing in Bray Parish namely: -

HA 7 - 380 Residential Units

HA 11 - 450 Residential Units

HA 17 - 25 Residential Units

HA 18 – 100 Residential Units NB: The plan for the relocation of the Thames Valley Hospice has been approved by RBWM for this site. We attach a copy of RBWM's documents provided for the

Hospice Planning Decision making process (Appendix B). You will see from this document the current congested situation on the A308 and we contend this Hospice would be better placed within the new Heatherwood/Ascot Hospital Development, where the existing Paul Bevan Facility is already situated.

HA 23 - 100 Residential Units

You will see from page 7 of the Bray Parish Neighbourhood Plan that this represents a significant 25% increase on the 4,249 homes in the parish and represents a large incursion into the local Green Belt greatly reducing the "green gap" between Windsor and Maidenhead and between Holyport Village and Maidenhead. In addition to the above; plans have been approved for approximately sixty plus dwellings on the Water Oakley/Bray Studios site.

Bray Parish Infrastructure.

Bray Parish is crossed by two main roads, the A308 which is a main route connecting Windsor and Maidenhead running parallel with the Thames and the A330 running from Maidenhead to Ascot/Bracknell. These two roads are already under pressure from the existing volume of traffic, without the additional vehicles associated with further development.

A308

The A308 running from the Braywick roundabout is single carriageway and particularly narrow (6.5 metres wide) from Braywick to the junction with Monkey Island Lane. In the past there were plans to build another carriageway for this road but cul-de-sac development along this section of road now precludes this possibility.

There are traffic tailbacks in peak periods with queues of vehicles waiting to enter the Braywick Roundabout often with stationary traffic back to the junction with Tithe Barn Drive. In the last year this situation has got worse with the opening of the new link road in Maidenhead, which has increased the traffic moving through Bray Village to and from the A308. This change in traffic has also put more pressure on the Holyport Road and the mini roundabout at its junction with the A308. The section of the A308, in the vicinity of the Upper Bray Road and the Holyport Road junctions, is acknowledged as one of the worst areas in RBWM for atmospheric pollution, with the narrow road and surrounding buildings acting as a canyon (see Holyport AQMA - Appendix C).

At the Windsor end of Bray Parish the A308 is subject to daily tailbacks of traffic wishing to access the roundabout underneath the Windsor Relief Road. This is not a new phenomenon as this has been the situation for the last 20 years at least. Peak period traffic now is invariably tailed back to The Willows Roundabout and often extends back to Oakley Court Hotel.

It should be remembered that even if there is no further development planned in the vicinity of the A308 there is already permission granted for sixty plus houses at Water Oakley/Bray Studio and the Phoenix Gym off the A308 at Fifield Road. The Phoenix Gym has in excess of 800 members and the vast majority of them will travel by car using the A308.

Windsor Racecourse has applied to build a 150-room hotel adjacent to their racecourse.

You will see from the above that the already serious traffic and pollution problems on the A308 can only get worse without the further development proposed in The Borough Local Plan. All the potential sites in Bray Parish detailed in the Borough Local Plan will directly impact on the A308 and add to the "urban sprawl" of both Windsor and Maidenhead.

None of this takes into account any increases in traffic likely to be caused by commuters using the new Cross Rail service, or the effect on the A308 of the Smart M4 Motorway Project. Construction traffic could (and should) be restricted to the Motorway network but road works on the M4 will certainly push traffic off the motorway onto the surrounding road network. The A308 runs parallel to the motorway for two junctions and will be used by motorists as an alternative route.

The local bus service is too infrequent to have any mitigating effect on the volume of traffic.

There is a cycle route along the A308 but for most of the way it is shared with the pedestrian footpath. The shared path is so narrow that it is not possible for a push chair/wheelchair and a cyclist to safely pass one another. In view of this, cyclists often use the vehicle carriageway further complicating the situation and adding to the congestion.

A330

The A330 Ascot Road runs from Braywick Roundabout south towards Ascot and Bracknell. The road through Holyport Village is too narrow for large vehicles to safely pass one another without mounting the footpath. In order to alleviate this situation RBWM has implemented a weight limit on vehicles travelling through Holyport Village. The suggested alternative route directs vehicles on to the A308, thus increasing the traffic there, and then on to B class roads before rejoining the A330 from the unclassified Drift Road. The Drift Road also is a significant "through route" for traffic travelling between Ascot/Bracknell and Windsor and volumes are increasing due to the A330/A308 congestion. The close proximity of Legoland, Windsor ensures that there is significant through traffic on the Drift Road.

In peak periods, stationary traffic on the A330 tails back through Holyport from the Braywick Roundabout to Forest Green Road and Touchen End. This traffic includes school runs to Holyport College; the number of pupils attending is currently 356, which will increase to 548 over the next few years.

When the Smart M4 Projects starts the Triangle Site (adjacent to the Ascot Road and Braywick roundabout) will be used as a construction depot for at least 6 1/2 years, which will add to surrounding area's traffic and pollution. Once the works are finished, going from 6 lanes to 8 on the M4 will increase the areas traffic pollution. As part of the M4 works, the existing A330 Bridge, over the M4 will be demolished and replaced. Construction traffic will, by necessity, have to travel to and from the Braywick Roundabout to the construction depot further adding to the congestion in the area.

Vehicles trying to dodge the tail back often turn off across Holyport Green to use the Holyport Road or down Forest Green Road through Moneyrow Green thus adding to the congestion at the Holyport Road mini roundabout on the A308.

Large scale, house building projects, outside the borough at Bracknell and Ascot will almost certainly result in further increases of traffic as commuters travel to Maidenhead Station to access Cross Rail.

Flooding

Bray is bordered by The River Thames and a significant part of the parish is located in the river floodplain. In addition to this river flooding other parts of the parish suffers from surface flooding. Sites HA7 and HA11 both have significant flooding issues associated with Lambeth Beds (often referred to as Thames Gravels). Fifield for example is not shown on the Environment Agency maps (see page 11 of the Bray Neighbourhood Plan) as being susceptible to flooding but nevertheless regularly suffers from surface water flooding not associated with the river system.

Sites HA18 and HA 23 are adjacent to the River Thames and significant sections of the sites are in the floodplain.

Much of the parish has an extremely high water table. This is due in part to The Cut and The Bourne, which are tributaries of the Thames this means the water table is often less than one metre from the surface.

Although RBWM as part of the planning approval conditions require developers to provide competent Sustainable Urban Drainage Schemes (SUDS), we have seen from the planning approval for the Phoenix Gym that such schemes are difficult and costly to get right. The Phoenix Gym site is on the Fifield Road, the flooding there is nothing to do with the River Thames. One year after planning approval the condition requiring a suitable SUDs scheme has yet to be provided

and so we are rightly concerned and skeptical that building on the proposed sites will not exacerbate existing problems.

Sewage

Combined with problems regarding surface water flooding is the very real concern with regards to the disposal of waste water. Other areas within Windsor and Maidenhead share the same issues of watercourse and main river management, ground water levels and highway surface water, in particular Old Windsor Parish which also has concerns with regards to combined flows to the Windsor Sewage Treatment Works (STW) at Ham Island. The following is taken from the Stilwell Report and is reproduced with kind permission of Jane Dawson Chair of Old Windsor Parish Council.

The combined (foul) drainage issues are the responsibility of Thames Water (TW). They collect combined flows from an area much larger than the Parish of Old Windsor; it includes the town and surrounds of Windsor. Thames Water brings the sewage to the Windsor Treatment Works at Ham Island. (3.3 page 6)

"Thames Water has concerns regarding Waste Water Services in relation to this area. Specifically, the sewerage network capacity in this area at present is considered unlikely to be able to support the demand anticipated from development. Drainage Infrastructure is likely to be required to ensure sufficient capacity is brought forward ahead of the development. In the first instance a drainage strategy would be required from the developer to determine the exact impact on existing infrastructure and the significance of the infrastructure to support development. It should be noted that in the event of an upgrade to assets being required, up to three years lead in time could be necessary for the delivery of the infrastructure." (9.1 Page 15)

Broadband

The broadband service in the parish is patchy with a significant number of "not spots" and areas of very slow service.

Future Trunk Roads

In order to improve traffic flow in the whole of the Thames Valley area serious consideration should be given to a M40, M4, M3 link motorway; this could be achieved in the local Maidenhead area by upgrading the A404 from theA4130 Henley Road junction to motorway standard north to the M40 at High Wycombe - Handy Cross Junction. A new, motorway standard road, could then be built south from the Henley Road junction to a new junction 9 on the M4, to be situated in the vicinity of Shurlock Row.

Other Local Infrastructure

During the consultation period for Regulation 18, local residents were given to understand that their very real concerns regarding the local infrastructure would be reviewed and an updated Infrastructure report made available for comment at the Regulation 19 consultation. This has not happened. The Parish Council understands from comments made by the Managing Director of RBWM that infrastructure will now be reviewed as part of each planning application. This is not good enough as there should be an overarching infrastructure plan. In the period available for this consultation it has not been possible to look at the infrastructure requirements, but it is unlikely that schools, doctors, dentists and other services are operating at less than full capacity and as such would not be able to cope with the proposed 25% increase in population.

HA7: Land south of Harvest Hill Road, Maidenhead

RBWMs proposal for this land is for 380 residential units.

The southern and low part of this site is subject to flooding associated with the large Ditch (Drain on Map) and from The Cut. The site then rises up to Harvest Hill Road. The sections have different owners, including Maidenhead Golf Club who own one section which is used as a practice area. A Member confirms that the lower part of this site endures regular flooding.

Access to the site would be from Harvest Hill Road which is already used as a rat run during peak times, when A308(M) is busy onto the M4, for traffic going onto the A404(M).

Apart from flooding there are other issues including pollution and noise from the close proximity of the A308(M) and A404(M) affecting this proposed.

Also this area is part of the green gateway to Maidenhead and a necessary part of the area's green lung.

It was noted in the Bray Parish Neighbourhood Plan that our residents cherish this open green open space that separates Maidenhead Town from the motorway network.

Regulation 18 site HA9: Land South Of the A308(M), west of Ascot Road and north of the M4 (known as The Triangle Site), Maidenhead

RBWM has identified in Policy BD2 that this site "has potential for future employment uses". This area is prone to flooding and building on this green belt land would lead to an increased flooding risk for nearby communities (see Flood report extract below). It is also understood that Thames Water has expressed concerns regarding sewerage in the area.

This land is surround by roads, not just by part of the A404(M) which has 4 lanes as detailed in the consultation, but by the M4 which is soon to go from 6 to 8 lanes, A308(M) which is 4 lanes and A330 (Ascot Road). Traffic is already an issue in the area, and will get worse with industrial/warehousing all exiting onto the Ascot Road. How will this traffic be managed (see Traffic report extract below)? The site would be affected by noise and air quality (see detail from Traffic Report below) which will be poor from the pollution from these surrounding roads. Travelling to and from the site will be car dependent.

This road locked site is an important open and green entrance to Maidenhead and a green gap between Maidenhead and the Village of Holyport. It is much appreciated by local residents and its hedges and trees are also considered of high scenic value, this includes the hawthorn hedge that lines the Ascot Road before the M4 bridge travelling away from Maidenhead, which all provides an important green 'lung' for the area. Coming off the M4 roundabout this green space provides a rural aspect and conveys a feeling of well-being before entering the urban environment on the outskirts of Maidenhead town centre. The current undisturbed nature of the site means that there is a high level of bio diversity and ecological value to the site which is again appreciated and valued by local residents.

N.B. Since the Traffic and Flood reports were commissioned in 2014; it has been confirmed that this site will be used by Highways England for the M4 Construction Compound 5. The area to be used for this is on the eastern side which is less prone to flooding. Bray Parish Council are working with Highways England to try to mitigate impact of this on local residents and surrounding area.

Detail below is extracted from a Report commissioned by Holyport Preservation Society and is used with their agreement.

The report is titled

"The Assessment of Flood Risk for Proposed Development Sites at Holyport" written by: Dr Harvey J.E. Rodda FRGS

dated: March 2014

N.B this report in its entirety has been provided to RBWM.

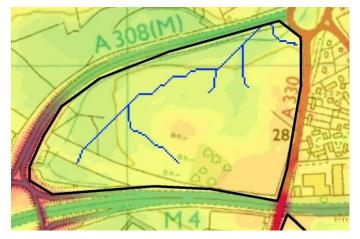


Figure 1. The Cuts DTM and flow pathways (blue lines) for HA9.

The Digital Terrain Model (DTM) ground levels range from 21m AOD (spot height in dark green) to 33m AOD (spot height in red) taken from an airborne survey and is accurate to +/-0.3m.

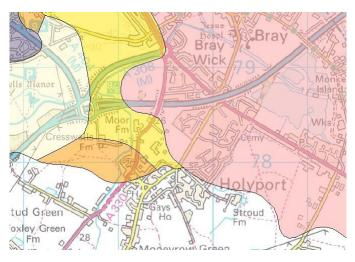


Figure 2. EA groundwater vulnerability map for HA9 and surrounding areas.

Major aquifer high vulnerability: purple, intermediate vulnerability: pink. Minor aquifer high vulnerability: orange, intermediate vulnerability yellow.

The soils are characterised by an area of freely draining loamy soil to the east with slowly permeable seasonally wet clay soils to the west.

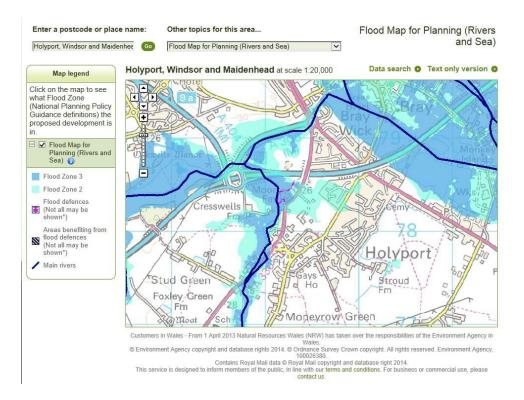


Figure 3.

The most accurate information on the current flood risk is provided by the EA in the form of maps and predicted flood levels based on the results of detailed flood modelling studies. Such studies to predict the extent of fluvial (river) flooding have been undertaken on the River Bourne. This information forms the basis of the EA Flood Zone maps which can be accessed on the internet. The dark blue lines indicating the Cut and River Bourne are classified as main rivers. The predicted

extent of flooding is shown in terms of the 1 in 100 year outline (zone 1 – high risk) and the 1 in 1000 year or extreme flood outline (zone 2 – medium risk).

Conclusion

This study has investigated the background conditions at the proposed development site and made an assessment of the risk of flooding at the site based on published information. The risk of flooding from a range of sources is summarised in Table 1 below. Overall the risk of flooding is considered as high and therefore the site should be rejected as potential development areas.

Table 1. A summary of flood risk from difference sources at the site HA9

Type of Flooding	Flood risk
Fluvial	High
Surface Water	High
Groundwater	High
Sewer	Medium

End of report extract.

Detail below is extracted from a Report commissioned by Holyport Preservation Society and is used with their agreement.

The report is titled

"EDGE OF SETTLEMENT HOUSING SITES, AREA HA9 MAIDENHEAD – TRIANGLE M4, A308(M) AND ASCOT ROAD*

written by

Dermot McCaffery MIHE MIRSO Highways & Transportation Consultant, dated March 2014

N.B. this report in its entirety has been provided to RBWM

Summary

The Holyport Preservation Society has collected considerable traffic data for volume, speed and vehicle weight that has been supplied by RBWM on the lead up to these representations and where relevant that data will assist in providing a factual base to the representations made.

LOCAL HIGHWAY NETWORK

The site is located close to the village of Holyport on the south side of Maidenhead town. The highway network in this vicinity is made up primarily by the M4 motorway at Junction 8/9, the A308(M) motorway spur, the A308 Maidenhead to Windsor Road and the A330 Maidenhead to Bracknell road. Due to the proximity of Maidenhead to the motorway network and the affluent nature of the conurbations most roads suffer extreme peak hour congestion. This is evidenced by the recorded poor air quality at the point where the M4 crosses over the A308 Windsor Road in the 2013 Air Quality Progress Report for the Royal Borough of Windsor and Maidenhead. The most up to date data for the air quality under the M4 bridge on the A308 which shows an increase from 54.7mg/m3 (2010) to 61.13 mg/m3 (2012). The National Air Quality Objective and EU limit is 40 mg/m3. As a result it is the recommendation of the RBWM as part of the Local Transport Plans and Strategies to reduce roadside emissions by adopting a range of measures to reduce the volume of traffic at peak time.

The M4 'smart motorway' (previously known as managed motorways) will commence in early 2016 to 2018 from Junction 3 to beyond Junction 12 and will effectively cater for the increase in motorway traffic for the next 20 years. As the motorway will be increased from six lanes to eight a peak time increase in traffic volume and associated pollution of 33.3% can be expected. This will add to the rising air quality pollution problems. The Borough's local roads (Windsor Rd, Upper Bray Rd/Priors Way and Holyport Rd) within the AQMA cumulatively contribute 16.35 μ g/m3 which is 57% of the local NO2 concentration

29.34 $\mu g/m3$ from traffic 'transitting' i.e. static and slow moving at the Holyport Road mini roundabout. The remaining 12.99 $\mu g/m3$ which is 43% is attributable to the M4 contribution.

Most junctions suffer extensive queuing at peak times and this impacts directly to public transport frequencies and reliability. Future planned housing growth in the Warfield area of Bracknell Forest will add significantly to the existing traffic issues on A330 Ascot Road corridors the most direct route to the M4 motorway, A404 to the M40 and to Crossrail in just 4 years' time.

Staff, pupils (500) and deliveries to and from the Holyport College opening this year will have also have a significant detrimental effect on the A330.

The inclusion and programmed provision of the Stafferton Way link at the south east of the town centre will make the A4/A308 route to the M4 more attractive by removing the current delays experienced by travelling through Maidenhead town centre. This will add more peak hour pressure to the Braywick roundabout with the "domino effect" on queuing on the A308Windsor Road and A330 Ascot Road.

Bus services are generally hourly with 3 routes through the village. These services travel between Holyport and Maidenhead along the A308 which is heavily congested at peak times. This limits the convenience of these services as replacements to employment commuting by car.

AREA HA9 MAIDENHEAD - HIGHWAY AND TRANSPORTATION CONSIDERATIONS

The site is located within the triangle formed by the M4, A308(M) and the A330 Ascot Road. The site has a total area of 25.5ha.

The Area Analysis document prepared by the Council considers that there could be the potential for a direct access to the A308(M)motorway spur. This is wholly unrealistic and contrary to Highway Agency policy. In the unlikely event that the HA agrees to a junction onto the A308(M) the dual carriageway nature of the motorway spur would mean that all vehicles ingressing or egressing the development would have a direct impact on the signal junctions at Junction 8/9 and at the Braywick roundabout. These junctions are operating significantly beyond their practical capacity at present and the scope for further capacity improvements is severely limited. It is more realistic to consider all access to this site being gained from the A330 Ascot Road. As such, there would be an immediate impact on traffic conditions in Ascot Road. At present, peak hour traffic is stationary for most of the period with queues extending south for 1.8km to Stud Green and regularly beyond the junction with Forest Green Road.

With the stationary traffic extending past the likely site access junctions there must be doubt about whether the junctions could operate satisfactorily and safely. Safety is a very real issue on the A330 and local residents have over many years been campaigning and have made representations with the support of local Councillors to RBWM to implement a width restriction on HGV's using the A330 for the safety of residents, pedestrians and road users. *N.B. Updated 2016 HGV restrictions are now in place.*

The Braywick roundabout has limited options for capacity improvements. The developers of the site would have to demonstrate that suitable improvements could be delivered that would accommodate the additional traffic that would be generated by the development PLUS modelled traffic growth which would need to include the housing growth at Warfield and the opening of Crossrail both of which would be realised within the likely forecast years for the development.

This must all be without detriment to the prevailing traffic conditions on The A308(M) and A308 Windsor Road. The site is not accessible to non-car modes of travel. The congestion on the immediate network detailed above means that bus services are not frequent, unreliable and would not be convenient alternatives to car travel. At present, a single bus service travels along Ascot Road which runs 4 times per day. The Ascot Road presents significant severance between the site and the rest of the built up areas of Holyport and Bray where the nearest local facilities and primary schools are located. The lack of suitable alternative modes of transport would result in a car-dependent development which is contrary to National Planning Policy Framework objectives. This is a particular concern in the morning peak period which is heavily influenced by the "school run". The only local primary school for this catchment area is in Stroud Farm Road (2.1km). Access to this is only practical by car adding to the existing traffic problems, as it would be too far and/or too dangerous for children to walk or cycle to this school. This additional car traffic would impact on the Braywick roundabout, Ascot Road to the south of the site, Holyport Road and the Holyport Road/Windsor Road approaches to the roundabout.

Any development would require additional access road junctions to meet with RBWM highway design guidance. Additional junctions would require the provision of a right turn lane in accordance

with the Department for Transport's requirements as set out in the technical design memorandum TD42/95 "Geometric Design of Major/Minor Priority Junctions". The proximity of the site frontage to junctions on the east side of Ascot Road would limit the opportunities for achieving access junctions with suitable junction spacing. The heavily trafficked nature of Ascot Road would dictate that the geometric design elements of the access junctions should not be compromised. A roundabout is an alternative access junction design but this would be "land-hungry" and would be severely compromised by the levels of queuing from the Braywick roundabout.

Conclusion

It is therefore my view that as a Highways and Transportation Consultant, I consider that development in this site is unsustainable.

End of report extract.

HA11: Land west of Windsor, north and south of the A308, Windsor.

RBWM are proposing 450 residential units, together with educational facilities, a strategic public open space, a formal provision for football and rugby pitches and a multi-functional community hub.

The local community feels very strongly that this site should be protected from any development as it is an essential part of the "Green Gap" that provides protection from the erosion of the boundaries between Windsor and Maidenhead. This "Green Gap" has been clearly identified in the Bray Parish Neighbourhood Plan which was adopted by Bray Parish Council in autumn 2016. This site is prone to flooding, particularly from surface water. Drainage is also an issue with problems already reported. There is also concern about the capacity of the local sewer network to handle development on this scale.

The development would result in the loss of good quality agricultural land (most of the land is classified as Grade 3 agricultural land). It would also impact on the rich biodiversity of the site. The A308 and the Dedworth Road both operate at capacity and experience daily congestion. With planning permission already granted for developments along the A308 at Water Oakley, Bray Studios and Windsor Racecourse this can only get worse, exacerbating air pollution. The safety of pedestrians is also a concern. The two garden centres are very important to the local community, providing employment (including for people with disabilities) and are regarded as assets to the area. There is no spare capacity at local schools, doctor's surgeries, hospitals and even at the Leisure Centre.

The Key considerations listed in the Borough Plan include Heritage. It is important to note that this proposal would adversely affect the Grade II* listed building on the site. It is also important to note that the Cardinal Clinic is adjacent to this area; this is a well-respected Community Mental Health Hospital with 23 inpatient beds and a massive outpatient department. It has been in existence for 40 years and the location was chosen because of the peace and tranquility of the surrounding area.

Policy 8.6.1 of the Borough Plan relates to Small Businesses and states "...the small business sector is vital to the social and economic well-being of the Borough. Enabling small businesses to develop and thrive can strengthen the local economy and increase business vibrancy, as well as leading to greater employment opportunities for local people." The development of HA11 would deprive the area of two local employers (i.e.: the garden centres), it would impact heavily on the two highly-regarded Bed and Breakfast establishments which are adjacent to the site as well as the Cardinal Clinic as detailed above.

HA17: Tectonic Place, Holyport Road, Maidenhead

RBWMs proposal for this site is 25 residential units. This is currently a successful business park set in a residential area of Maidenhead, close to the Village of Holyport. As Policy 8.6.1 of the Borough

Plan relates to Small Businesses mentioning that "...the small business sector is vital to the social and economic well-being of the Borough" we fail to understand why this site is being recommended for housing, particularly in line with RBWM policy 8.5.2, which states that "the Royal Borough may consider the use of available planning powers, to ensure that this supply remains, to ensure a vibrant and adaptive local economic base can thrive and prosper". The development of this site appears to be in contravention of these policies.

Site HA18 Land adjacent to Bray Lake

This site is subject to significant flooding from Bray Lake as this body of water is used to control water levels in the Thames and the surrounding area via sluices.

Plans for this site should have taken into account infrastructure constraints and Green Belt consideration given in the Infrastructure section in our regulation 18 submission and the Bray Parish Neighbourhood Plan. The RBWM approval of the Hospice planning application (17/00798/Full) does not appear to have done this.

Traffic on, and access to and from the A308 (Windsor Road) should have been a significant consideration when looking at any development on this site. The existing traffic congestion and pollution on the narrow A308 needs to be addressed. The location of the site dictates that all traffic generated by any development will enter and leave via this narrow section of the Windsor Road. You will see from the RBWM document attached that this road currently carries 18,000 vehicles per day. It was stated by an RBWM Councillor at the DCP meeting held on 18th July 2017 that this volume of traffic warrants a dual carriageway. As there is insufficient land available to build a dual carriageway this level of usage surely contravenes RBWM Policy 14.6.1 meaning that the Hospice Application should never have been approved on this site.

There is an infrequent bus service between Windsor & Maidenhead and so this cannot be used a means to reduce traffic.

Site HA23 Monkey Island Lane

This site is subject to significant flooding from Bray Lake as this body of water is used to control water levels in the Thames and the surrounding area via sluices. It is also subject to continuous noise pollution from the adjacent water treatment works.

Plans for this site should have taken into account infrastructure constraints and Green Belt consideration given in the Infrastructure section in our regulation 18 submission and the Bray Parish Neighbourhood Plan.

Access to and from the A308 (Windsor Road) will be a significant consideration when looking at any development on this site. Existing traffic congestion and pollution on the narrow A308 precludes development on this site.

Policies

We made the following comments at Regulation 18 regarding the policies, which were not taken into consideration.

Too many policies defined as Strategic, undermining the value of having Neighbourhood Plans (see BLP page 15 - List of Policies)

A total of 24 policies are defined by the Borough as being Strategic, leaving 22 that are not. We challenge that all those defined as "strategic" truly are in terms of their wording and whether they need to be. This is important as national policy guidance states that BLP strategic policies override NP policies in the event of their being any degree of conflict between them. "Conflict" can be as simple as a difference in interpretation.

This strategy by the Borough to define so many policies (which include a lot of detail) as strategic undermines the value of having Neighbourhood Plans and is against Localism.

Design policy SP3 is too detailed and will undermine Neighbourhood Plan policies (Policy SP3, especially sub-para 5 and paragraphs 6.2.5 and 6.2.11; comparison with policy SP7)

Infrastructure

Perhaps not strictly and directly related to undermining of Neighbourhood Plans but we are also deeply concerned that there is very little available yet that sets out what infrastructure will be delivered to cope with all this development.

We challenge the soundness of this BLP on the grounds of insufficient evidence on how the needed infrastructure will be provided.

Signed for Bray Parish Council

Cllr Ken Elvin Chairman